



### Silver Creek Development Lots

121-146 Stone Trace Drive Mount Sterling, Kentucky 40353

### **Property Highlights**

- +/-0.9- 11.96 AC for sale
- · Seven commercial development lots
- Excellent location just off Maysville Road and I-64 at Exit 110
- Area retailers, restaurants and hotels include Cattleman's Roadhouse, Ramada, Comfort Inn & Suites, Holiday Inn Express, Lee's Famous Recipe, McDonald's, Long John Silvers, KFC, Wendy's and more
- Close proximity to CHI Saint Joseph Hospital Mount Sterling, a 42-bed community hospital
- Zoned B-2 (https://bit.ly/B-2ZoningRegs)
- Sale Price: \$315,000 \$410,000 per acre
- · Lots also available for ground lease

### Offering Summary

**Sale Price:** \$315,000 - \$410,000 per acre

Total Size: 0.9 - 11.96 Acres

#### For More Information

### Paul Ray Smith, Jr

Executive Vice President
O: 859 422 4401
prsmith@naiisaac.com | KY #183529

#### Jim Kemper

Vice President
O: 859 422 4407
jimkemper@naiisaac.com | KY #189559

#### Zach Smith

Senior Associate
O: 859 422 4406
zachsmith@naiisaac.com





Lot #	Address	Size	Price
5	126 Stone Trace Dr	1.54 Acres	\$625,000
6	130 Stone Trace Dr	2.07 Acres	\$850,000
7	138 Stone Trace Dr	2.17 Acres	\$875,000
8	146 Stone Trace Dr	2.81 Acres	\$1,125,000
9	145 Stone Trace Dr	1.54 Acres	\$495,000
14	404 Campbell Way	0.9 Acres	\$295,000
15 B2	121 Stone Trace Dr	0.93 Acres	\$295,000

















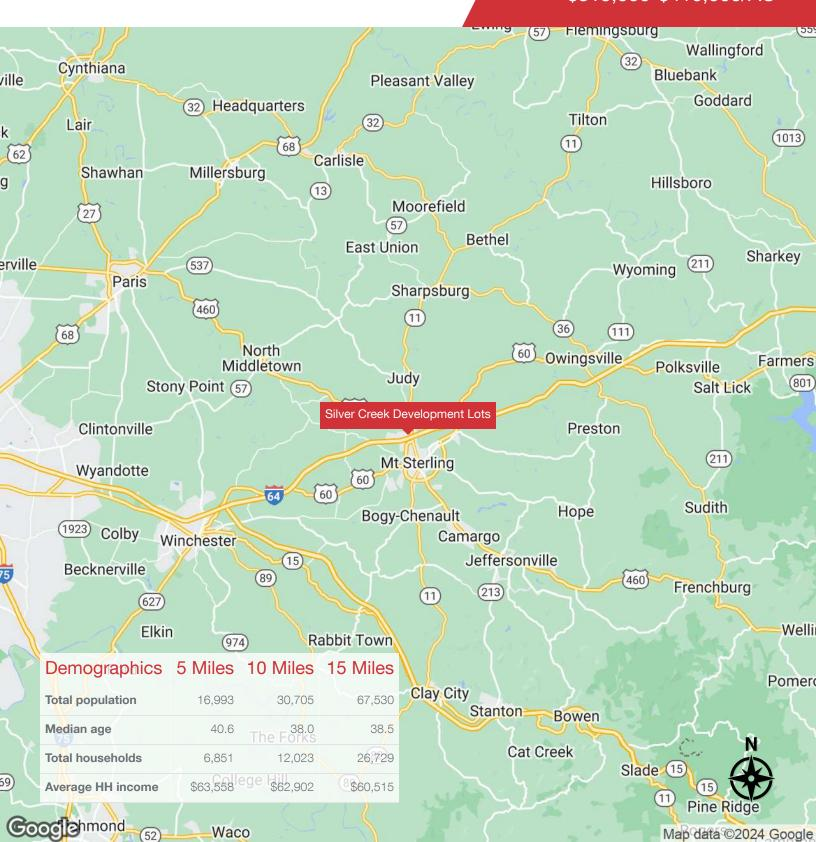




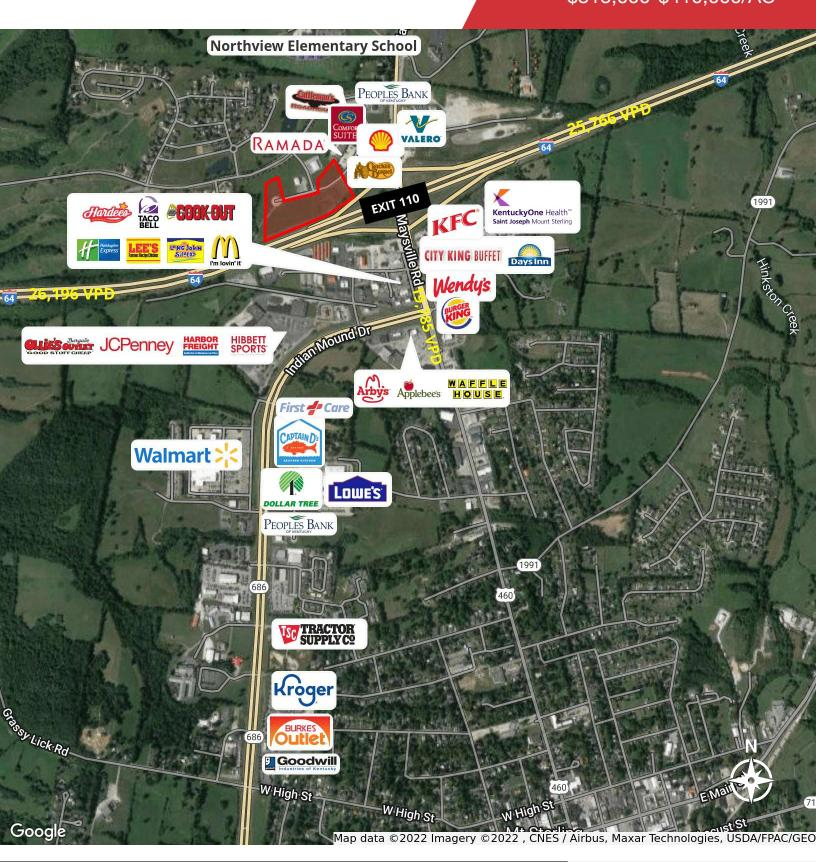


### For Sale

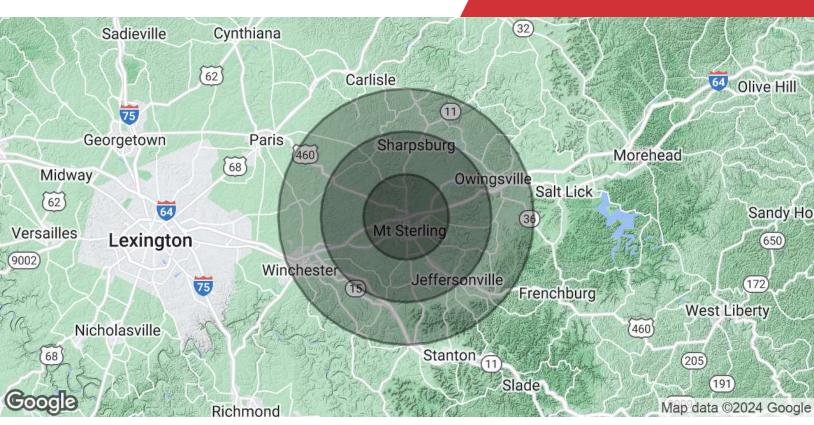
Up to 11.96 AC \$315,000-\$410,000/AC











Population	5 Miles	10 Miles	15 Miles
Total Population	16,993	30,705	67,530
Average Age	40.6	38.0	38.5
Average Age (Male)	39.7	36.7	37.5
Average Age (Female)	42.7	40.2	40.3
11			
Households & Income	5 Miles	10 Miles	15 Miles
Total Households	5 Miles 6,851	10 Miles 12,023	15 Miles 26,729
Total Households	6,851	12,023	26,729

<sup>\*</sup> Demographic data derived from 2021 STDB