

#### 600 Keene Centre Drive

Nicholasville, Jessamine County, KY, 40356

#### For More Information:

Jamie Adams, CCIM, Vice President

+1 859.422.4413 • jadams@naiisaac.com







# Executive **Summary**



#### **Property Details**

Suite 600

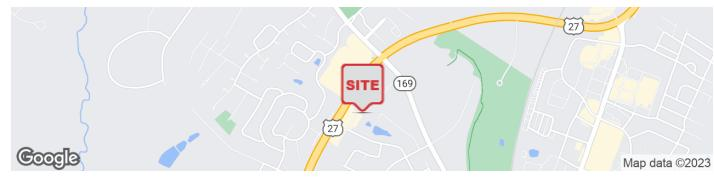
Rental Rate \$16.50 PSF NNN

Building Size 18,833 SF

**Cross Streets** 

US Highway 27 & Keene Centre Drive

#### **Location Map**



Demographics
Total Households:

Total Population: Average HH Income: Median HH Income:

3 Miles	5 Miles	10 Miles
11,114	15,280	84,125
29,643	42,596	205,452
\$63,714	\$70,528	\$85,091
\$58,553	\$45,563	\$50,150







# Complete Highlights

#### PROPERTY HIGHLIGHTS

- Right end cap available last space remaining!
- Keene Centre is a mixed-use, +/-18,833 SF two-story building located in Nicholasville, one of the fastest growing counties in Kentucky
- Suite 600: +/-1,950 SF end cap with windows/natural light down the entire front and side of the suite
- Ample parking on three sides of the suite
- Located at one of the few signalized intersections on US 27 Bypass, across from Lowe's, Rite Aid, several branch banks, numerous medical offices and KentuckyOne Health's recently developed hospital facility
- Strategically positioned 10 miles South of Lexington, on well-traveled 5-Lane Bypass that connects North
  and South Nicholasville and provides Lexington travelers with easy access to Southern Kentucky
- Co-tenants include Bellaire Academy and Results Physiotherapy
- The Keene Centre area is home to Firehouse Subs, Anytime Fitness, Copper River Restaurant, Raising Canes and many others who bring significant traffic to the property
- Located on a major Highway that enjoys approximately 37,179 cars per day and is in the immediate vicinity of numerous residential developments







naiisaac.com

### Additional **Photos**







naiisaac.com



For Lease

#### Keene Centre Retail/Office

## Additional **Photos**










## Additional **Photos**







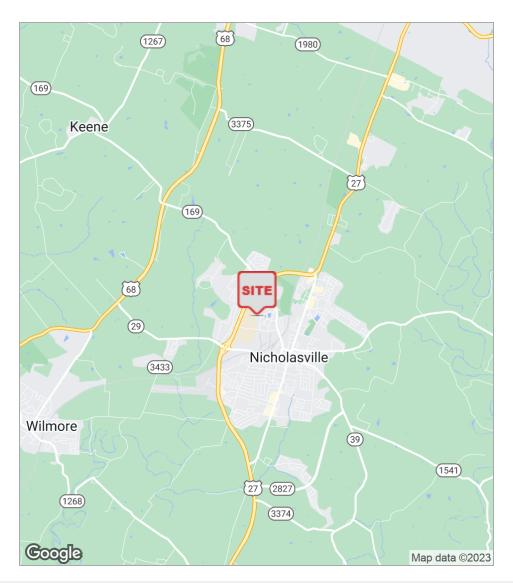
### Additional **Photos**







### Location Maps









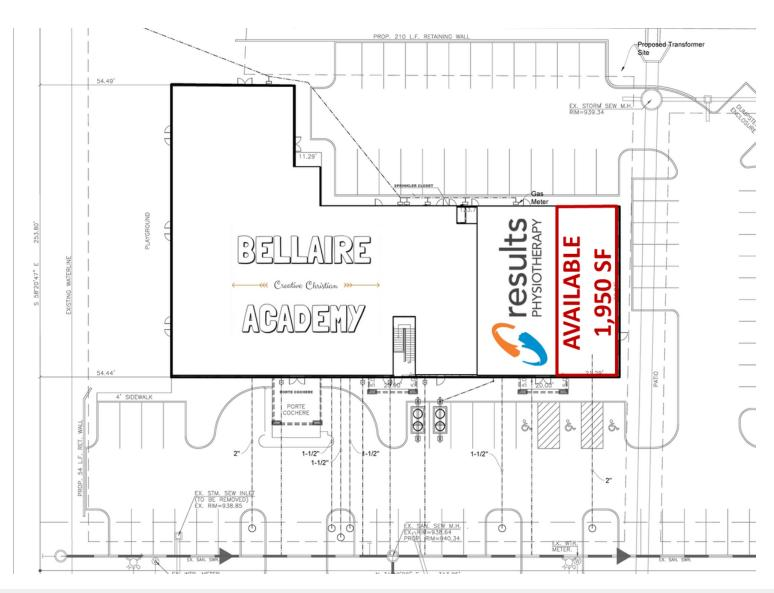
# Aerial **Photograph**







#### Site Plan



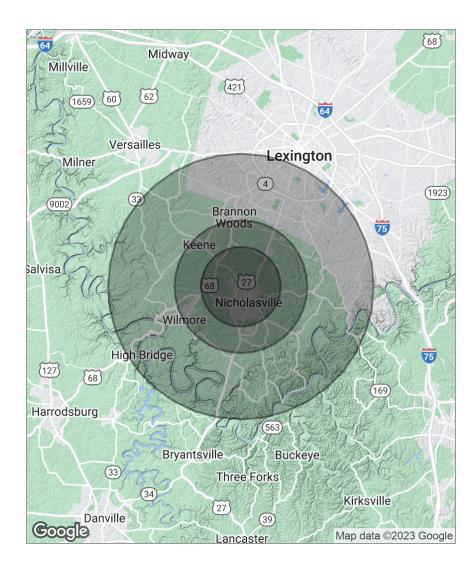




in

# Demographics Map

Demographic Profile	3 Miles	5 Miles	10 Miles	
TOTAL HOUSEHOLDS	11,114	15,280	84,125	
TOTAL POPULATION	29,643	42,596	205,452	
AVERAGE HH INCOME	\$63,714	\$70,528	\$85,091	
MEDIAN HH INCOME	\$58,553	\$45,563	\$50,150	







in